# The Healthy Landscape Approach to Landscape Management Planning

#### Wildland Fire Canada 2010

October 6, 2010 Kitchener-Waterloo, Ontario

**Dr. David Andison** 





## Who Is FRI?

- Foothills Research Institute (formerly Foothills Model Forest)
- Non-profit corporation founded in 1992.
- Partner driven knowledge & tool development
- 12 "Program" areas.
- Founding member of the Canadian Model Forest Network.
- Original land base ~ 3 million ha in the Hinton-Jasper area, but now much of western boreal Canada.
  - Always interested in new partnerships!





# The FRI Natural Disturbance Program

Understand patterns and process of natural disturbance,

and help partners integrate them into forest land management & planning.

## Original Interpretation of an NRV Strategy:

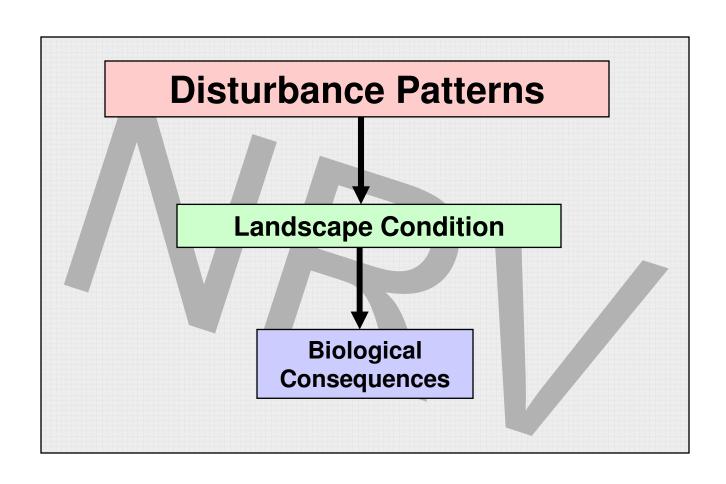


Coarse decision-making filters for forest management.

## Another Interpretation:

Use natural patterns as the foundation for <u>a process</u> of developing and evaluating regional land use plans and policies.

### The Three Box NRV Model



# **Economic and Social Need A Disturbance Patterns Landscape Condition Biological** Consequences

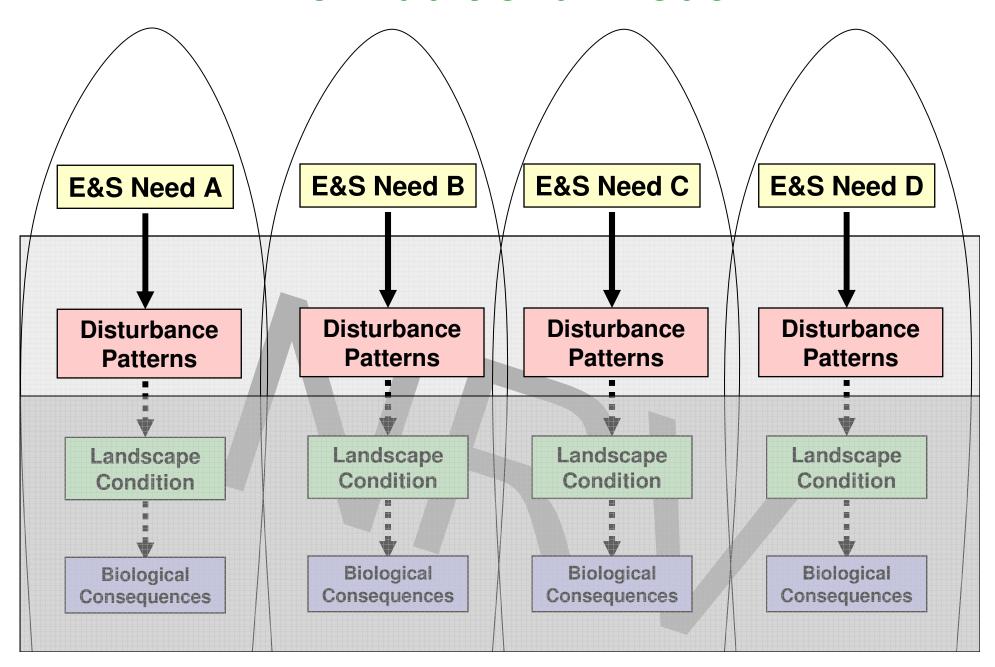
Management controls; "Levers"

Primary management effects;

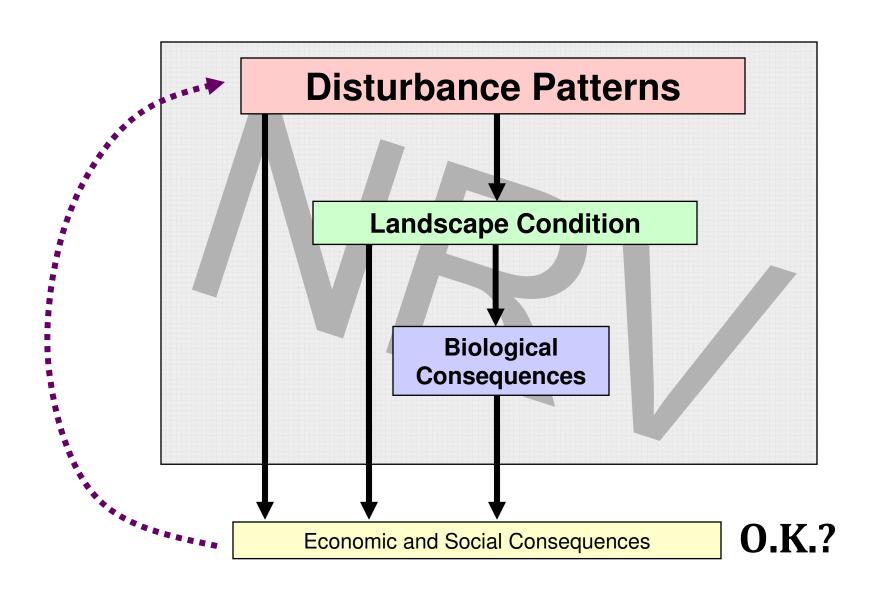
"Desired Future Forest"

Management outputs; "Fine Filter Values"

### **The Traditional Model**



# The Healthy Landscape Model



## The Healthy Landscape Hypothesis:

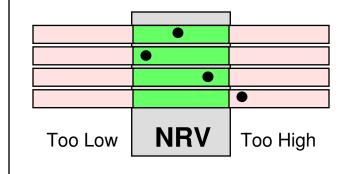
- 1. Landscape health is the ultimate measure of FULL sustainability.
- 2. Landscape health is directly related to biodiversity & ecosystem function.
- 3. Natural patterns are a proxy for biodiversity & ecosystem function.
- Natural patterns can be used as a universal foundation for <u>all</u> landscape management.
- 5. We can differentiate a "healthy" from an "unhealthy" landscape via simple indicators.

#### Landscape 1 is "Healthier" than Landscape 2

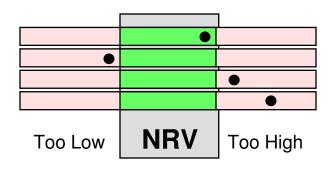
#### **Indicator**

Frequency Size Shape Severity

#### Landscape 1



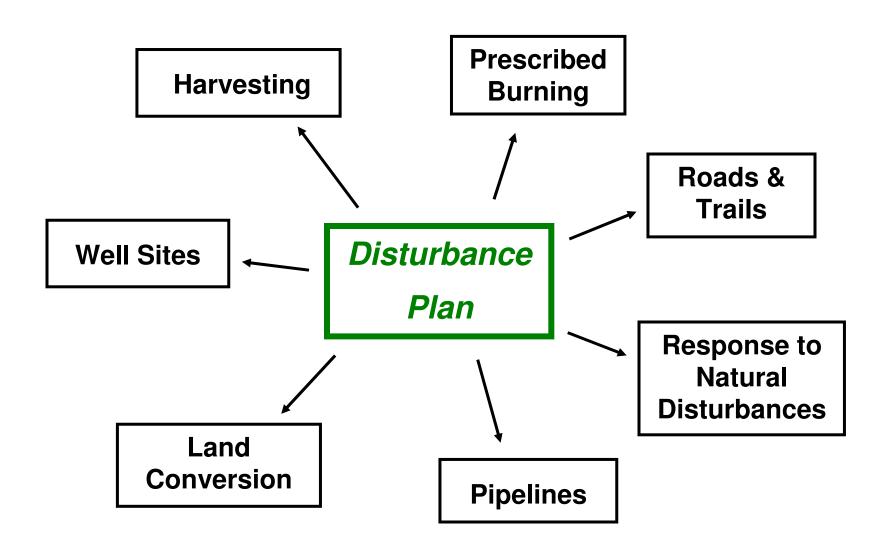
#### Landscape 2



Green = Measurable Historical Range

Red = Beyond Historical Range

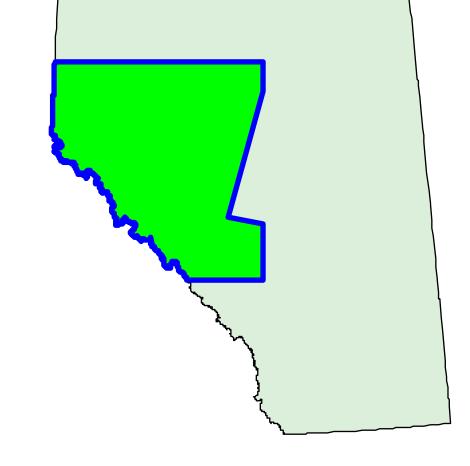
Black Dots = Current (point)

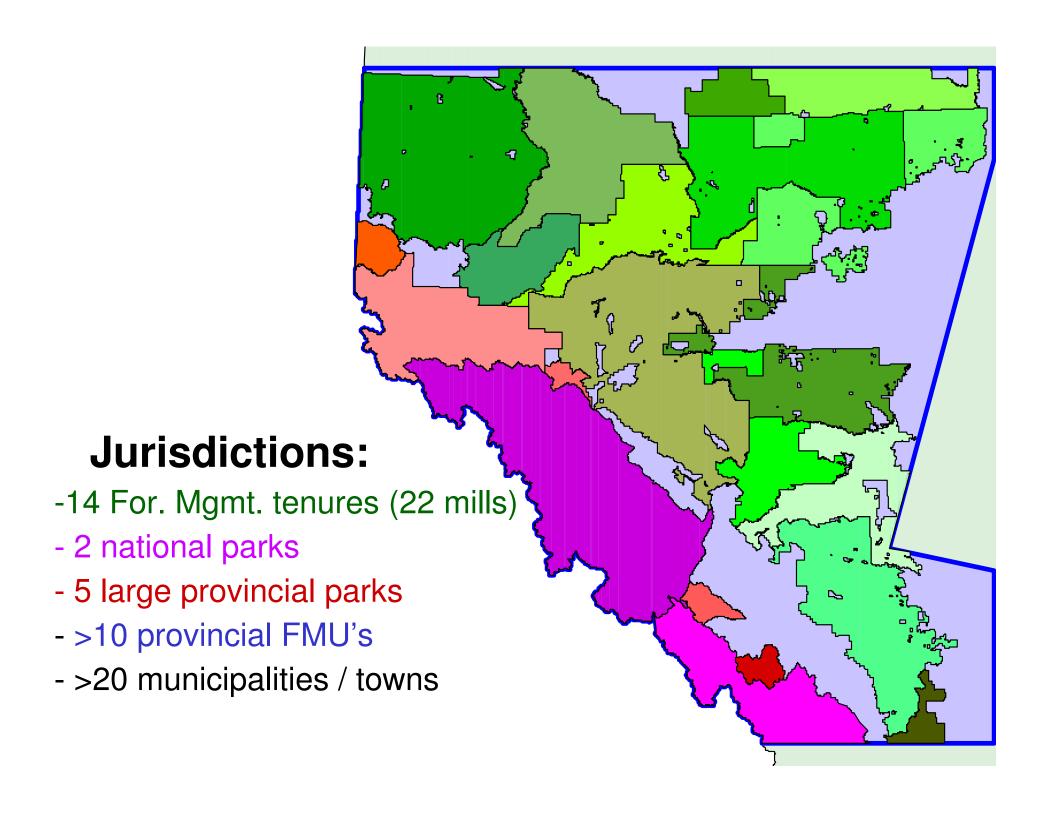


# The Upper Athabasca HL Study Area


11 Million ha

- MPB
- Wildfire
  - Water
- Recreation
- Natural Gas
  - Timber
- Grizzly Bear
- Woodland Caribou



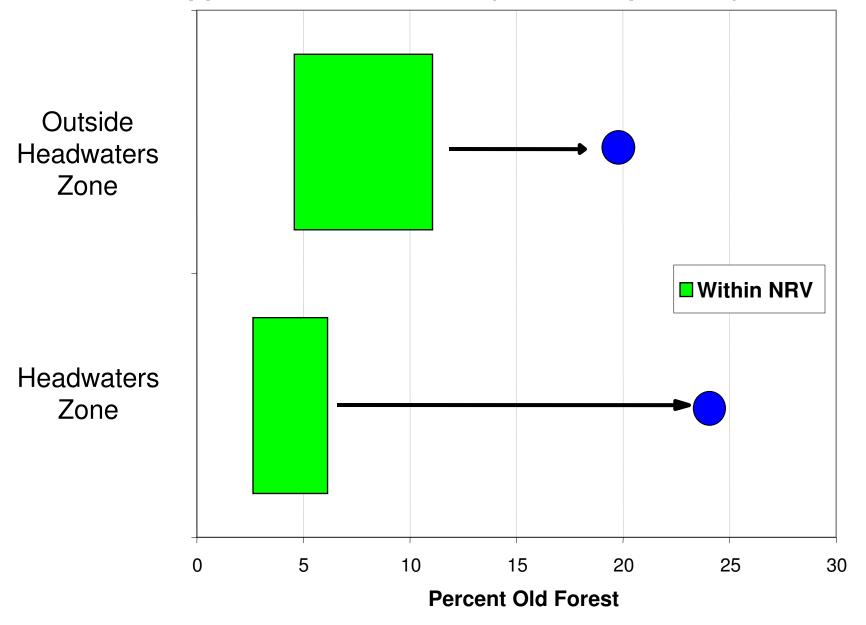


# **Current Condition of the UA Landscape**

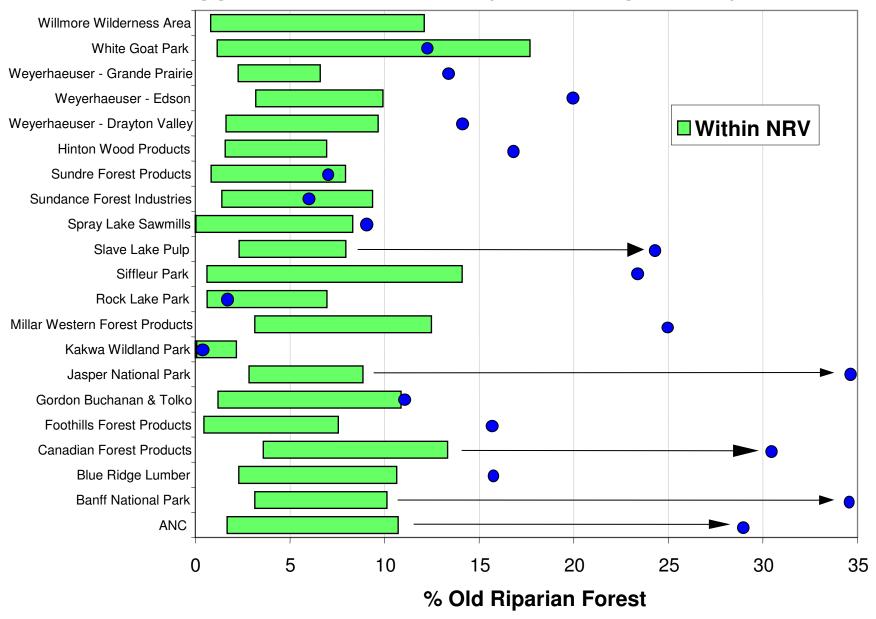


Green = NRV Red = Beyond NRV Blue = Current Condition RV

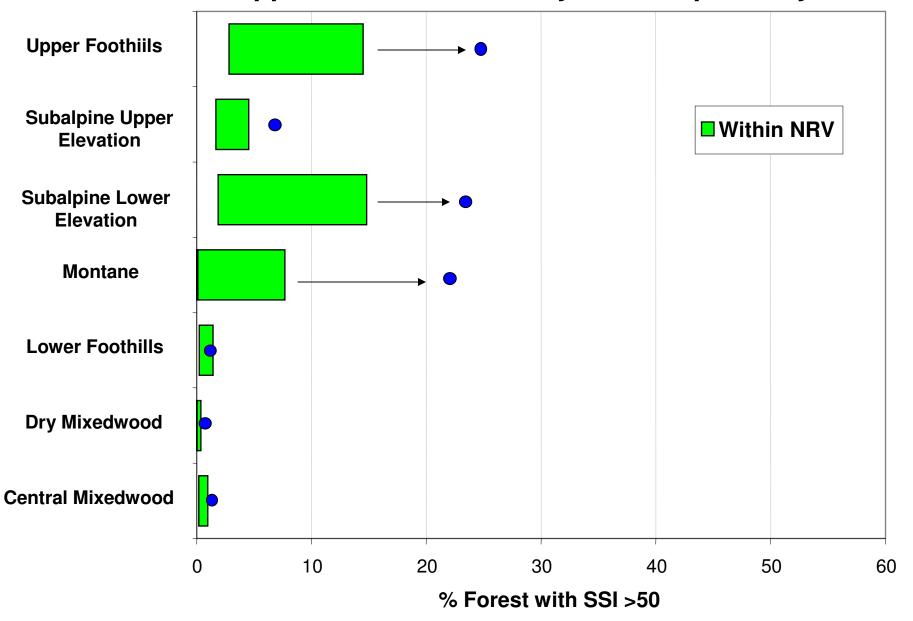
# Old Forest NRV and Current Condition For "Headwaters" for the Upper Athabasca Healthy Landscape Study Area



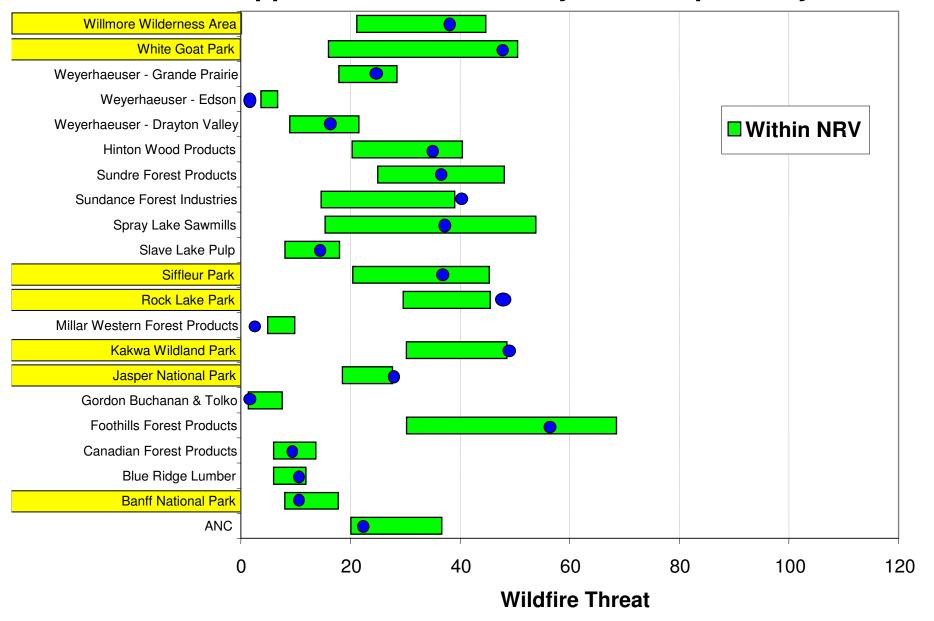
# Old Riparian NRV and Current Condition by Jurisdiction for the Upper Athabsca Heathly Landscape Study Area

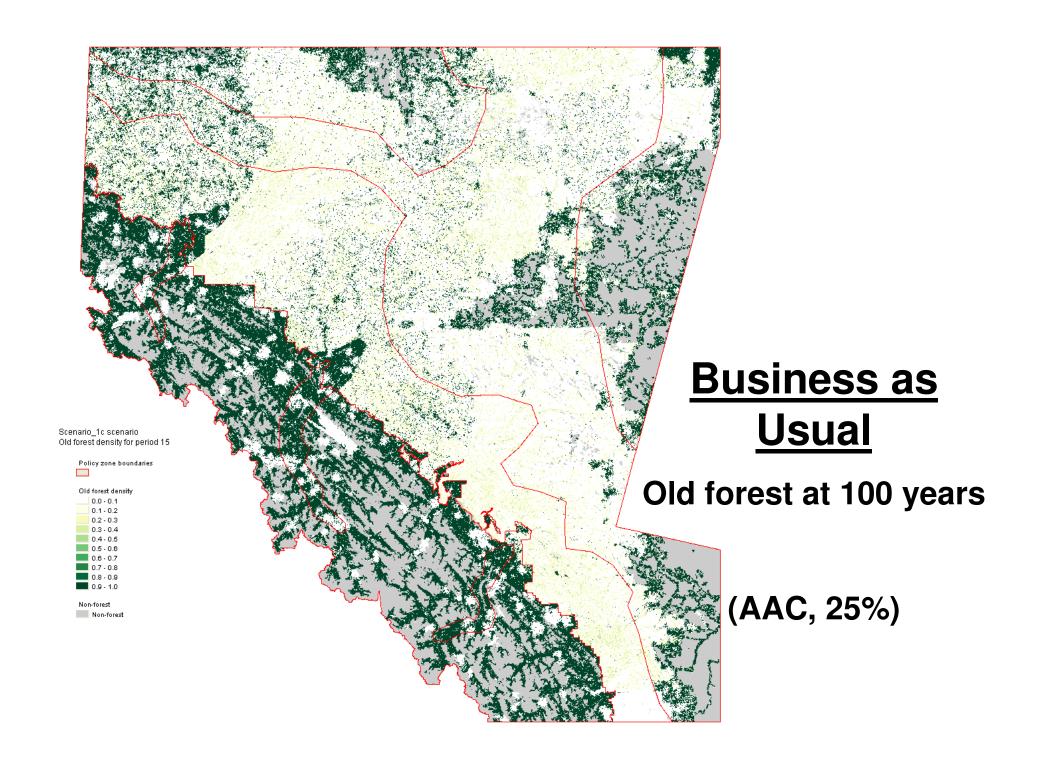


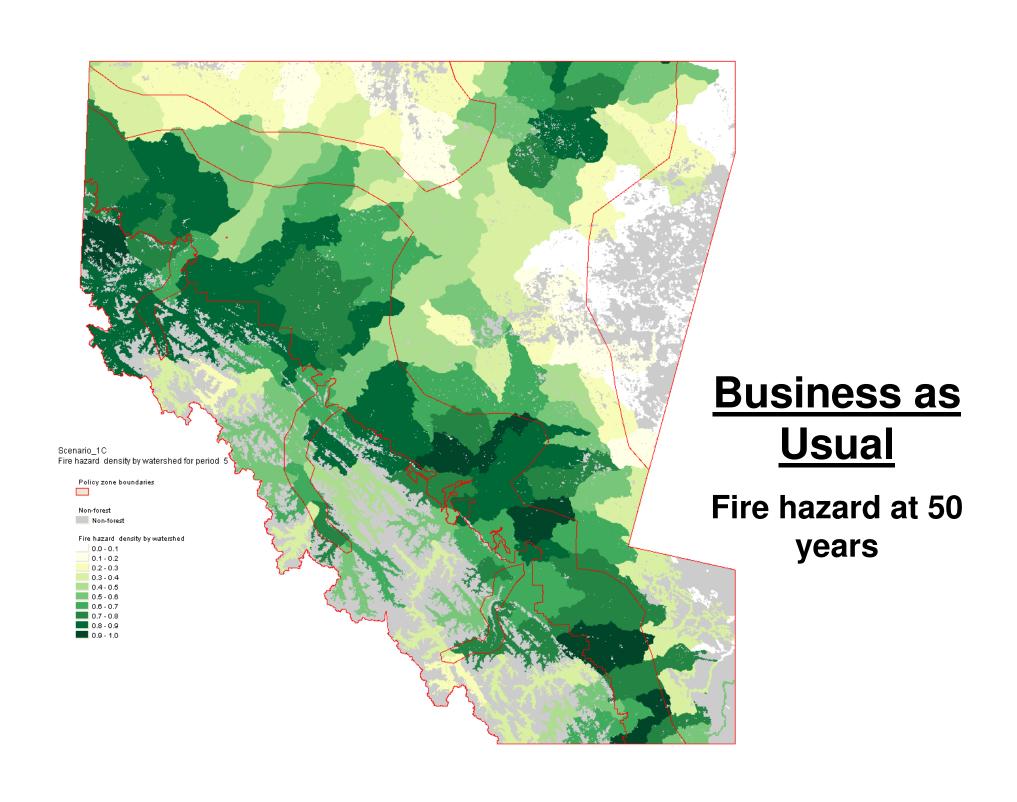
# MPB Threat NRV and Current Condition by Natural Subregion for the Upper Athabasca Healthy Landscape Study Area

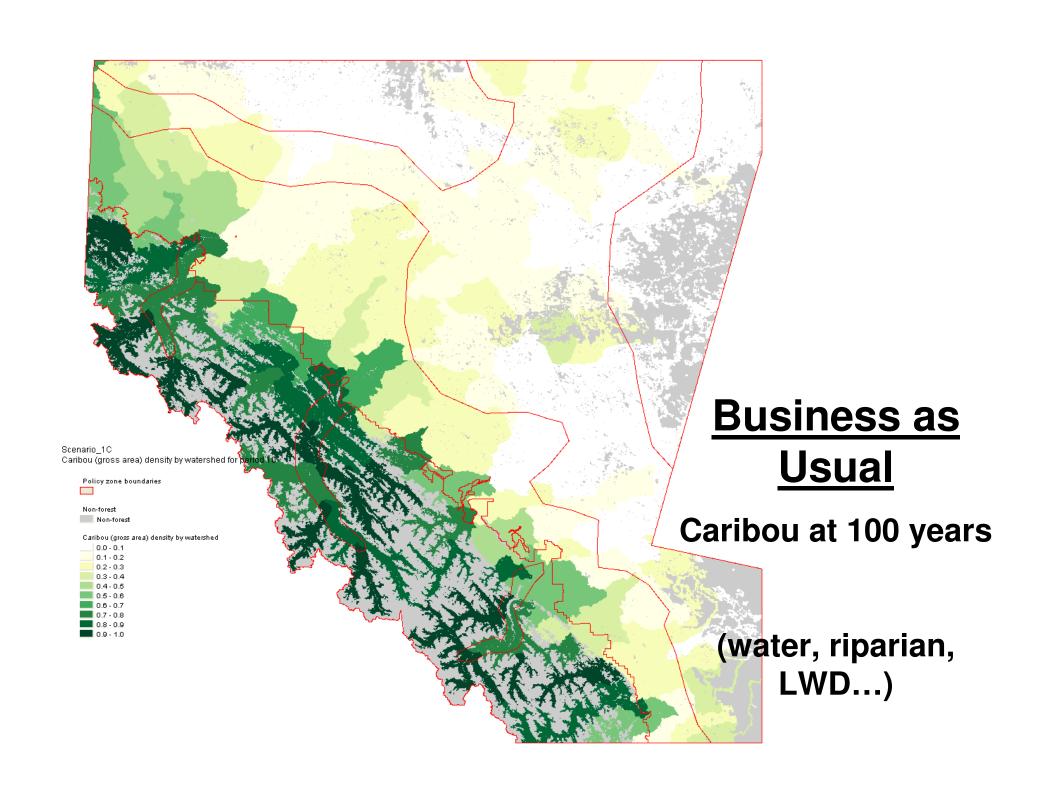


# Wildfire Threat NRV and Current Condition by Jurisdiction for the Upper Athabasca Healthy Landscape Study Area

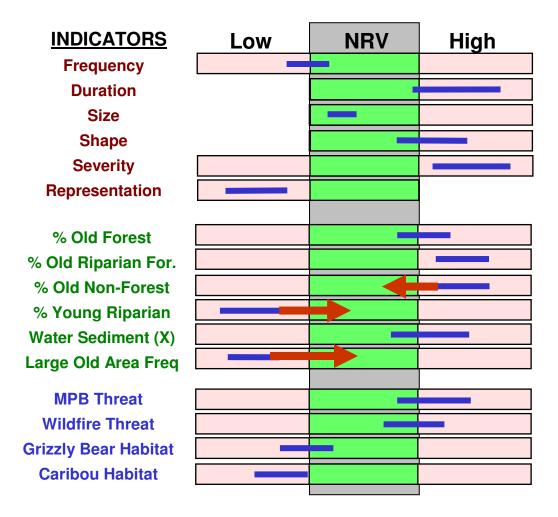




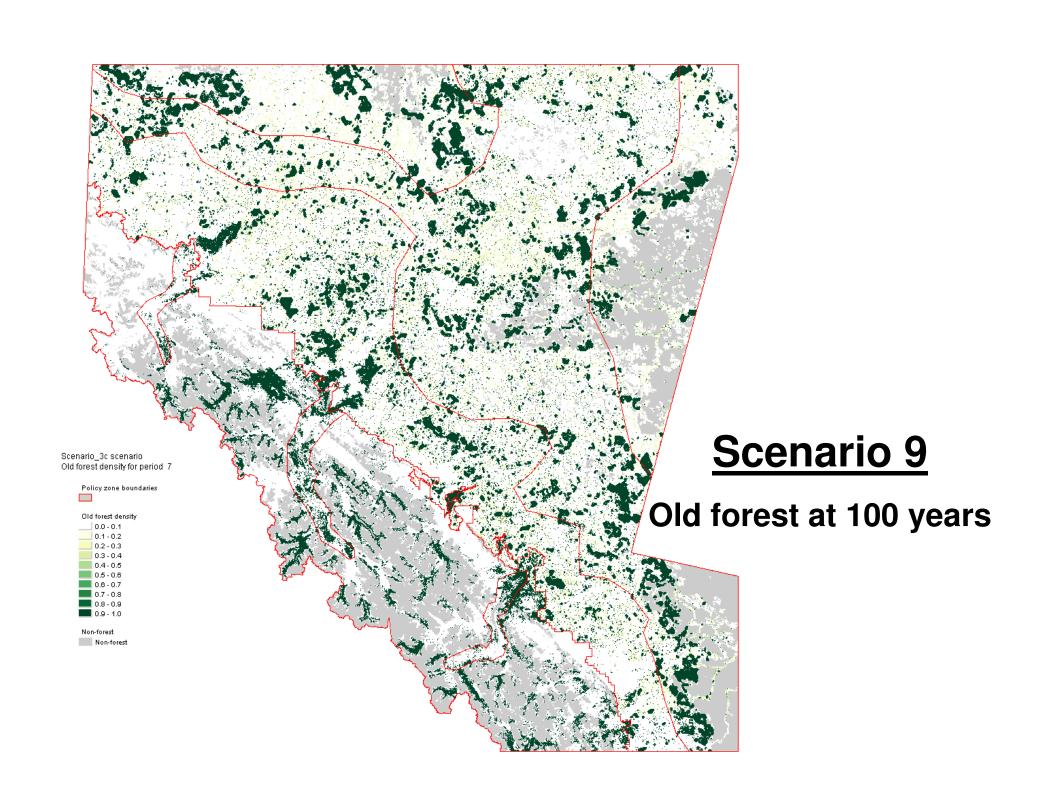


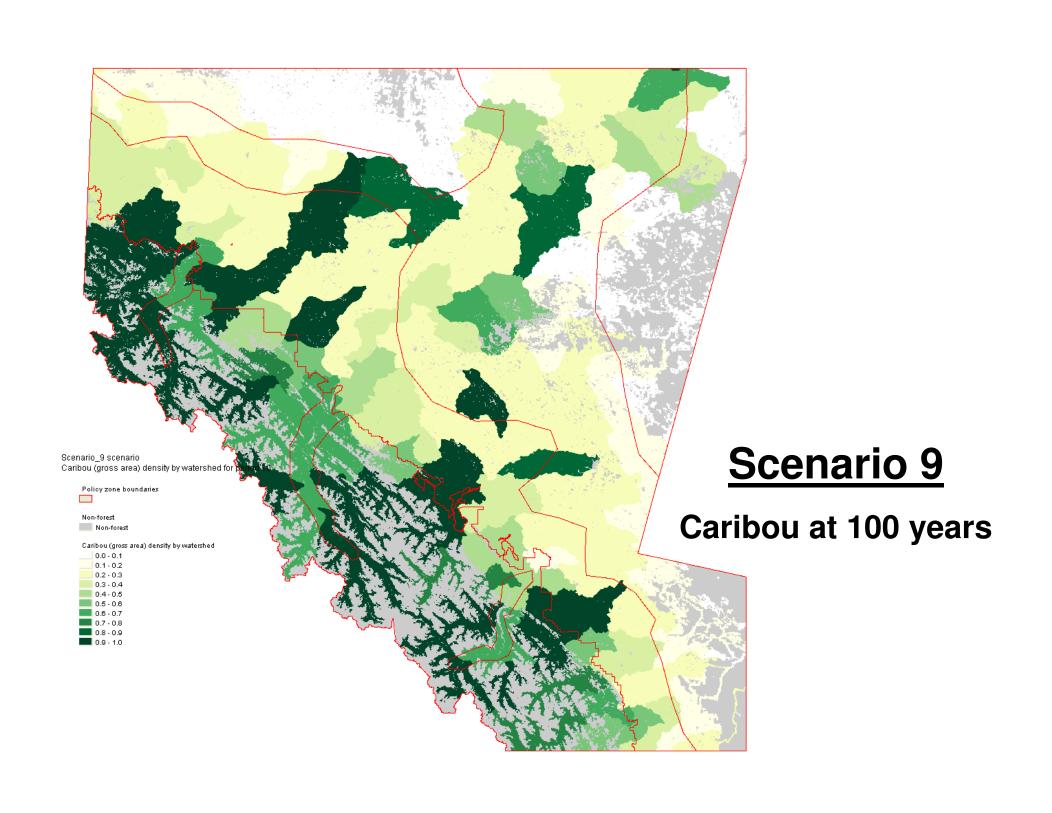


#### **Create a New Scenario:**



How? Ignore admin boundaries, rotate watersheds, allow very large disturbance events, ...and assume that fire is available.





## **Does HL Have Legs?**

- Different perspective.
  - inputs/outputs, process, importance of journey.
- Tool & information mining.
- It resonates.
  - Integrative
  - Cumulative
  - Simple & tractable
  - Science-based and ecosystem focused
  - Creates a new home for existing tools and new ideas
- Plenty of policy challenges.
  - Tenure (forest, energy)
  - Use of fire
  - Risk sharing
  - Roles and responsibilities
- Change is hard.

# Thank you!







Parks Canada Parcs Canada



